

Fundamentals of Conservation Commissions



Zachary Boyajian, Chichester Conservation Commission NH Association of Conservation Commissions November 5, 2022

WORKSHOP GOALS

- Where do Conservation Commissions (CCs) derive their authority? What are the primary roles of a CC? What are other potential roles of a CC?
- What can lead to success for a CC?

REGULATORY AUTHORITY



"FOR THE PROPER UTILIZATION AND PROTECTION OF THE NATURAL RESOURCES AND FOR THE PROTECTION OF WATERSHED RESOURCES OF THE TOWN."





"SHALL CONDUCT RESEARCHES INTO ITS LOCAL LAND AND WATER AREAS."

EXAMPLES:

- NATURAL RESOURCE INVENTORY
- FORESTRY MANAGEMENT PLANS
- BASELINE DOCUMENTATION
- BIOBLITZ
- EASEMENT MONITORING
- TRAIL HIKES



"Coordinate the activities of unofficial bodies organized for similar purposes and may advertise prepare, print, and distribute books, maps, charts, plans and pamphlets"

EXAMPLES:

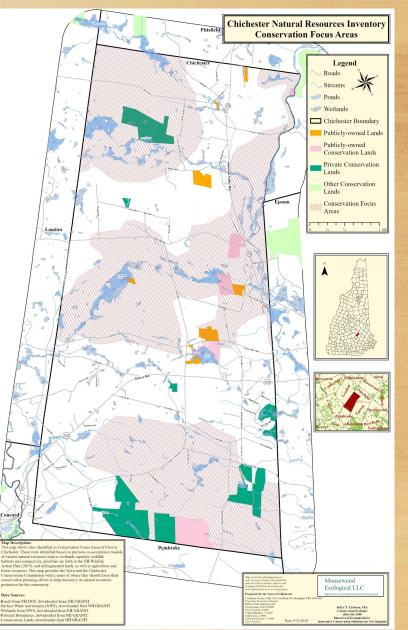
- NRI
- Conservation area plans
- Forestry management plans
- Trail maps

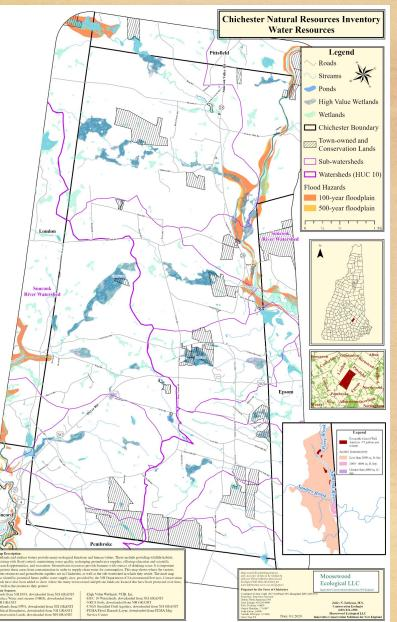




 "SHALL KEEP AN INDEX OF ALL OPEN SPACE AND NATURAL, AESTHETIC, OR ECOLOGICAL AREAS WITHIN THE CITY OR TOWN."








"SHALL KEEP AN INDEX OF ALL MARSHLANDS, SWAMPS, AND ALL OTHER WETLANDS IN A LIKE MANNER."





"MAY" RECOMMEND TO THE CITY COUNCIL/SELECTMEN OR DEPARTMENT OF NATURAL AND CULTURAL RESOURCES "A PROGRAM FOR THE PROTECTION, DEVELOPMENT OR BETTER UTILITIZATION OF ALL SUCH AREAS."

- Wetland/Natural Resource ordinances
- Land protection
- Conservation Areas
- Designate Prime Wetlands







"KEEP ACCURATE RECORDS OF ITS MEETINGS AND ACTIONS."



"RSA 91-A Access to Governmental Records and Meeting"

- "Meeting" quorum or majority of members
- In Person, Telephone, Electronic Communications
- Discussing or acting upon matters
- NOT Circulation of Draft Documents
- Post all meetings
- Minutes promptly recorded and open to public inspection in not more than 5 business days.
- NON-Public Sessions Acquisition sale or lease of real or personal property



"File an annual report which shall be printed in the annual town or municipal report"

"May appoint such clerks or other employees or subcommittees"

- Land Protection Committee
- Trails Committee
- Forestry Commission



CC – MAKE UP

- 3 7 Members appointed by Mayor (Subject to City Charter) or Selectmen
- Alternate members may be appointed in like manner
- "May appoint such clerks or other employees or subcommittees"
- Appointed for alternating terms
- May be on other Commissions and Boards
- One may be from the planning board



CC – POWERS

- Receive gift of money, personal property, real property within or outside political boundary by gift, grant, bequest subject to approval of governing body
- Acquire in the name of the municipality by purchase land or water rights or lesser rights such as easements subject to approval of the governing body.
- No commission, its member or designees shall enter private property with out permission (written or oral)
- Towns may appropriate money for the purposes, may be put in Conservation Fund under control of Town Treasurer.

OPTIONAL

THOMPSON TOWN FOREST

LAND MANAGEMENT

Forestry (revenue)
Community gardens/recreation/trails
Educational Events



CC – Optional Town Forest RSA 31 Sections 110-113

- The legislative body may establish City or Town Forest
- Encourage proper management of timber, firewood and other natural resource through planting, timber stand improvement, thinning, harvesting reforestation and other multiple use programs consistent with forest management program and any restrictions
- Managed by Forestry Committee 3-5 Members, Tree warden?
- May be managed by the Conservation Commission
- Proceeds from said Forest shall be place in Special Forest Maintenance Fund

SOURCES OF INFORMATION

- NHACC Networking with other towns
- UNH Cooperative Extension
- UNH GRANIT
- NH Wetland Mapper
- NRCS Web Soil Survey
- Wildlife Action Plan



WHY COMPLETE A WETLAND ASSESSMENT?


- An obligation of Conservation Commissions
- Component of Natural Resource Inventories
- To identify highest values wetlands in Town (e.g. for prime wetland assessment)
- Essential for impact assessment
- Component of wetland mitigation and restoration
- Important for buffer width justification
- Land use decisions



NEW HAMPSHIRE METHOD

- Last Updated in 2016
- Designed to compare wetlands
- Assesses 12 functions and values
- Generates a value (for ranking wetlands)
- https://nhmethod.org/

Method for Inventorying and Evaluating Freshwater Wetlands In New Hampshire 2013







CC – Wetlands Bureau Input

- State looks to CCs for input on wetland permits, permitby-notifications, and wetland mitigation
- CC may request a 40-day application hold for review
- May request a site walk (ask permission)
- Provide input to applicant, DES and Planning Board



INPUT ON WETLAND MITIGATION

- 1989 "NO NET LOSS OF FUNCTIONS AND VALUES"
 - Mitigation required by feds and states at certain thresholds (10,000 Sq Ft)
 - Individual municipalities may have mitigation requirements
 - Open Space Protection
 - Restoration
 - Creation
 - In-lieu fee
 - Stewardship Funds







- BASE YOUR COMMENTS ON RELEVANT RULES, REGULATIONS, ZONING
- Work with Planning Board to update zoning ordinance to address items outside of the scope of state wetland permitting





- BE PREDICTABLE

- consider a list of application considerations for your website
- Criteria for Accepting Easement

			Hudson NH 03051-4249	
CHECKLIST			Date Completed	
Project add	ress			a_2
Sheet(s)		Lot(s)	Property	an dana dia mandri ana dia ma
Name(s) of	wetland/l	ouffer impact		
Owner			Applicant	
	C	heck off Yes, No, or No	ARRATIVE REPORT FOR INFORMATION ON THE CHECK of Applicable in the appropriate circle regarding the document LIST IS TO BE ATTACHED TO THE HCC APPLICATION F	ntation provided
Yes N	Io NA		Questions/information Needed	HCC Comments
NAR	RATI	/E REPORT Existin gConditio		
		number, date, and desc		
		Is there evidence of alter	red wellands or surface waters on site?	
		All prime and other we immediate vicinityaffect	atlands in the vicinity, plus any wetlands/watersheds past the ed bythis project	
		 Description of each w 	etland and associated values	
		Wetland mapping result companyand qualification	ts - Including the flagging date and technique plus the name, ionsof the wetland scientist	
		Was property surveyed?	? If yes, the date of survey. (Please attach the survey plan)	
		National Wetland Inve	entory	
		 Vegetative cover type 	25	- 210
		e, Existence of vernal pe	ools and associated habitat	Description of the second
		 Unique geological an 		
		NH Division of Forest	inventory - For list of rare and endangered species, contact the ts and Lands (603)271-3623	
		 Wildlife and fauna sp. 	ecies, including estimated number and locations (large projects)	

-1-

Town of Hudson Conservation Commission



- BE CONSISTENT (to avoid this):





Don't try to function as a technical specialist, consider a thirdparty review for contentious/legal matters

HOW DO I FIND A PROFESSIONAL

- NH Joint Board of Licensure
 - List of certified professionals by name and town
 - NH Association of Natural Resource Scientists (www.nhanrs.org)
 - Certified Wetland Scientist







BUILD RELATIONSHIPS WITH PLANNING & MUNICIPAL STAFF







-IDENTIFY POSSIBLE SOLUTIONS TO PROBLEMS





QUESTIONS?

appreciate a town with a plan!